



Introduction and Project Process

Orientation: Site and History

03 Summary of Findings

Next Steps

Questions / Comments









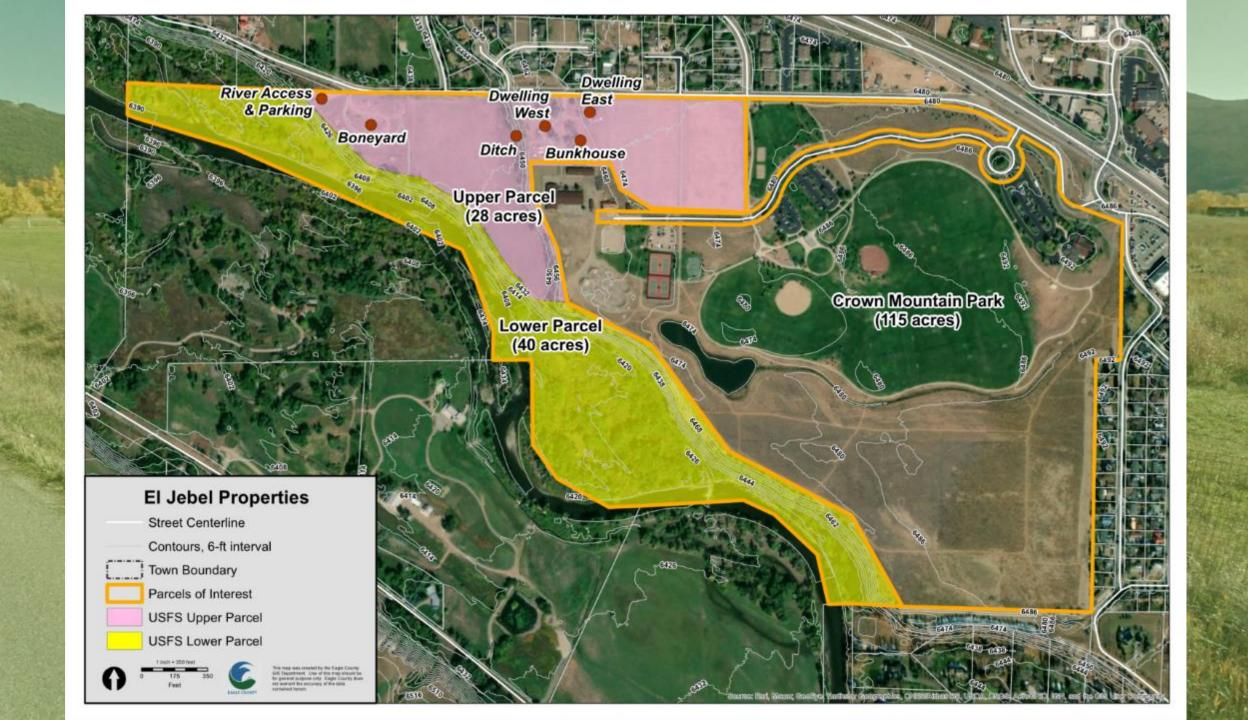
- 200+ local leaders, agencies, neighbors, members of the public invited – broad representation
- (6) 90-minute listening sessions
- Follow-up phone interviews

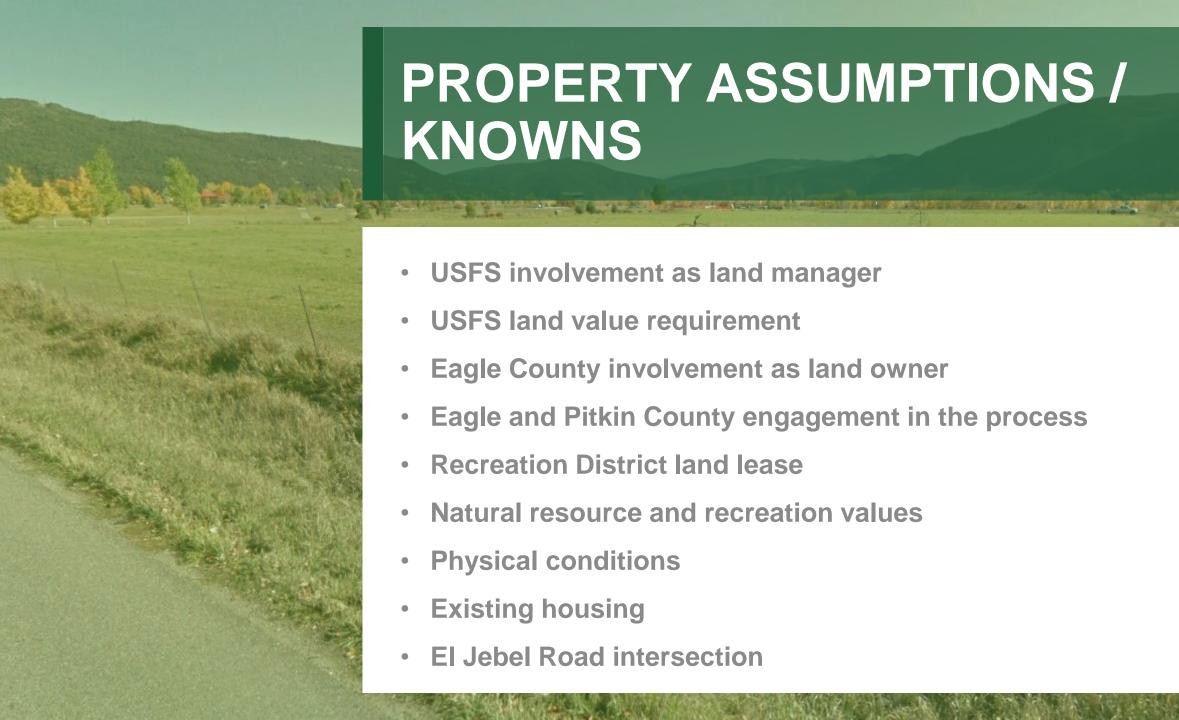
PROCESS




- 10+ year history of conversations
- 2005 and 2018 legislation
- September 2020 site visit
- USFS environmental review

HISTORY & BACKGROUND





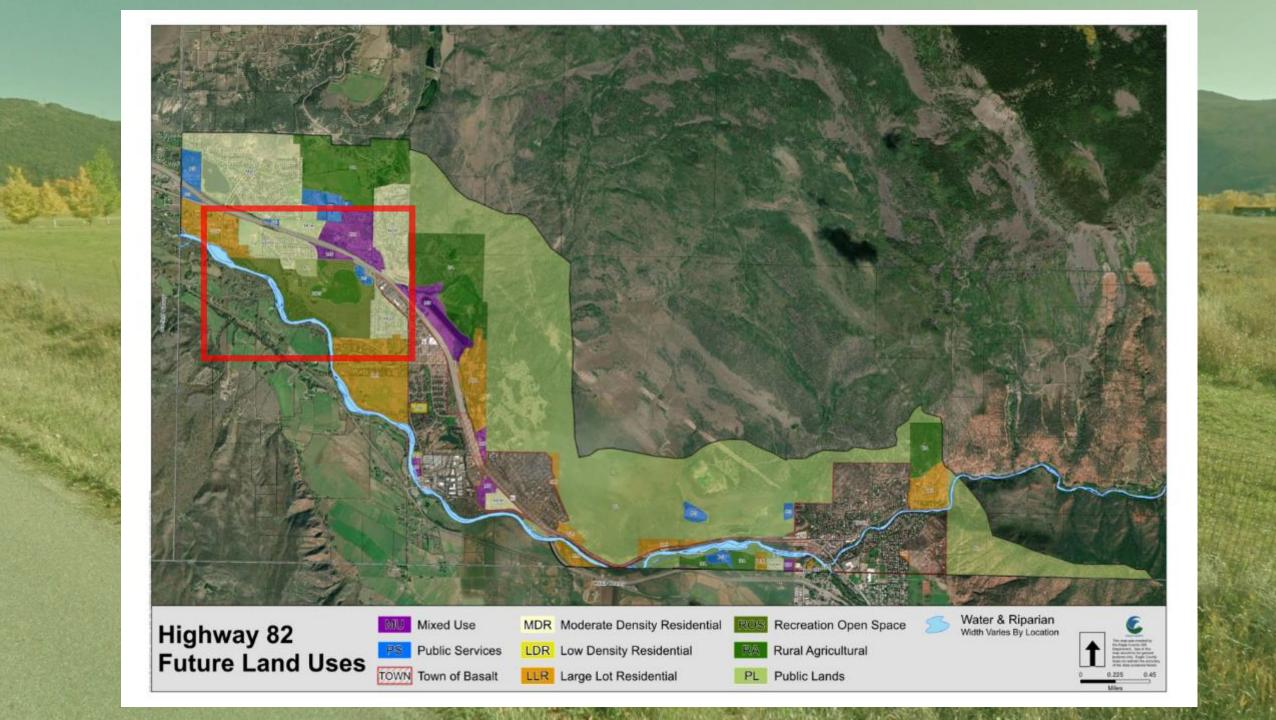


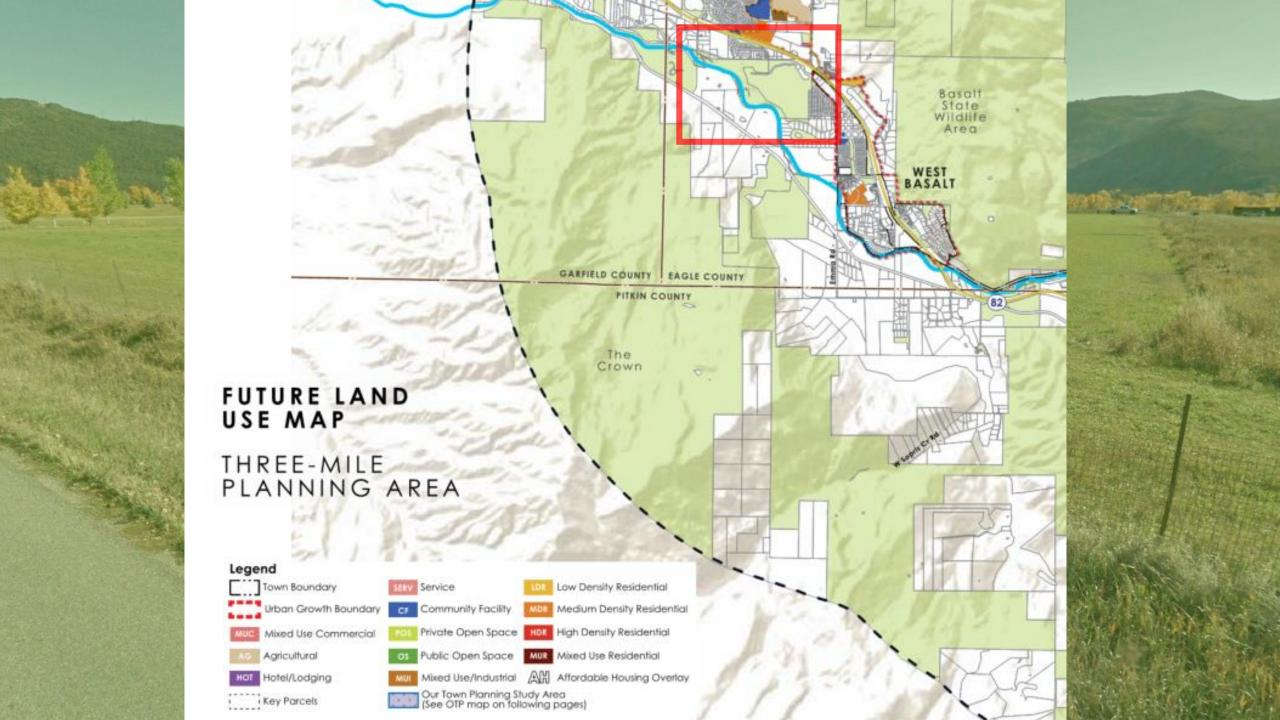


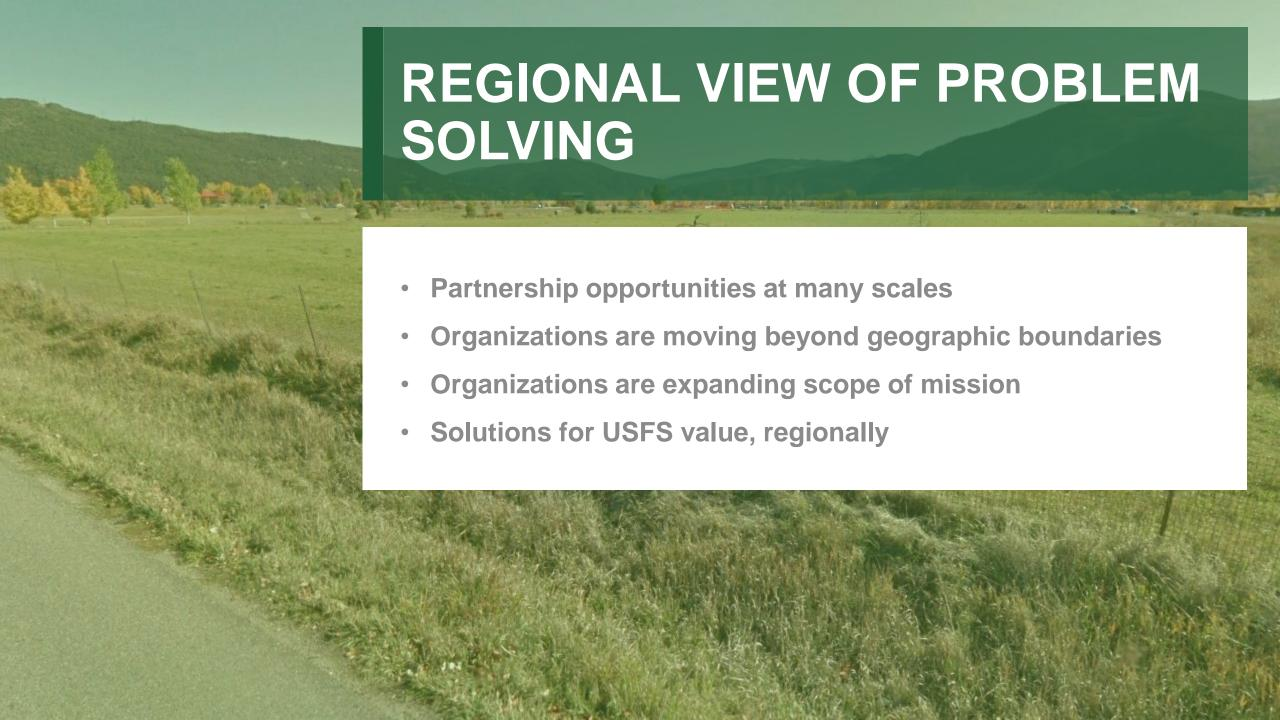


- Regional View of Problem Solving
- Physical Characteristics/
 Neighborhood topics
- Community Identified Uses
- Recreation, Conservation, Housing

FINDINGS: CATEGORIES










PHYSICAL CHARACTERISTICS AND SITE CONTEXT











- Concept of complementary uses;
 (2 = 2 + 5)
- Programming and infrastructure partnering
- Limited uses acceptable to the community-at-large

COMMUNITY IDENTIFIED USES









- Park interested in acquiring some or all of acreage
- Increasing demand and projected growth
- Numerous partnership opportunities (facilities and programming)
- Recreation values complement housing and conservation values

USE: RECREATION







- Lower parcel is undevelopable
- Conservation of lower 40 acres is assumed
- Continued public access is assumed
- Management planning is imperative
- Consideration for buffering of conserved acreage

USE: CONSERVATION



- High community need, well documented
- Growing collaboration between purpose-driven organizations



- Priority across participant groups, generally
- Numerous partnership opportunities
- Important to respond to neighborhood context
- Evaluate density alternatives for impact
- Consideration for appropriateness of aging adult housing

USE: HOUSING

